## **BC Planning and Development** 46 Valley Street

Start with Planning – planners and floodplain managers are here to help.
 Remember, no two properties or situations are created equally

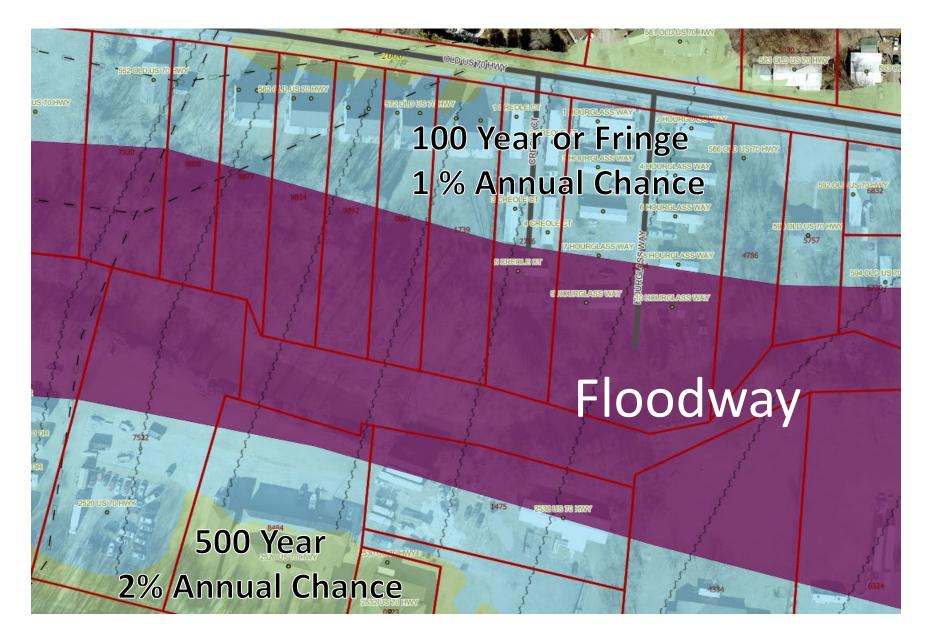
✓ Lobby is open 8 AM – 5 PM (Monday through Friday)

✓ (828) 250-4830

<u>helenefloodpermits@buncombecounty.org</u> (flood specific) or <u>planninginfo@buncombecounty.org</u> (all other inquiries)



BUNCOMBE COUNTY

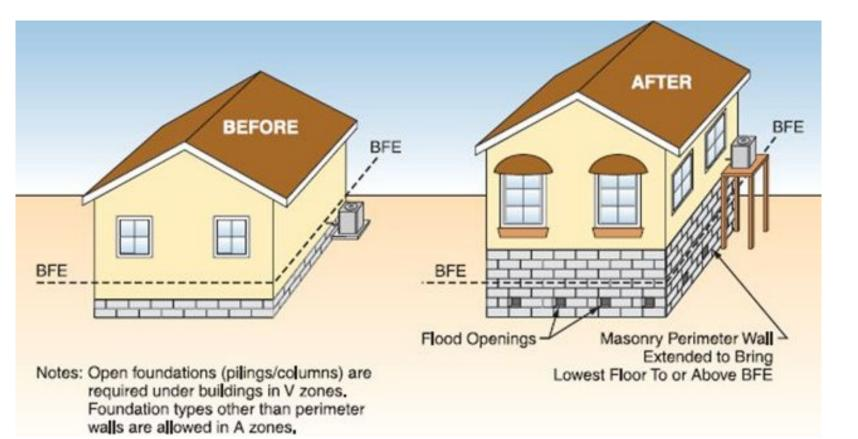


**BUNCOMBE COUNTY** 

#### **Flood Basics**

- NFIP
- NC Map Partner
- Flood Ins. Study
- Flood Maps
- SFHA
- Floodway
- 100 Year
- 500 Year



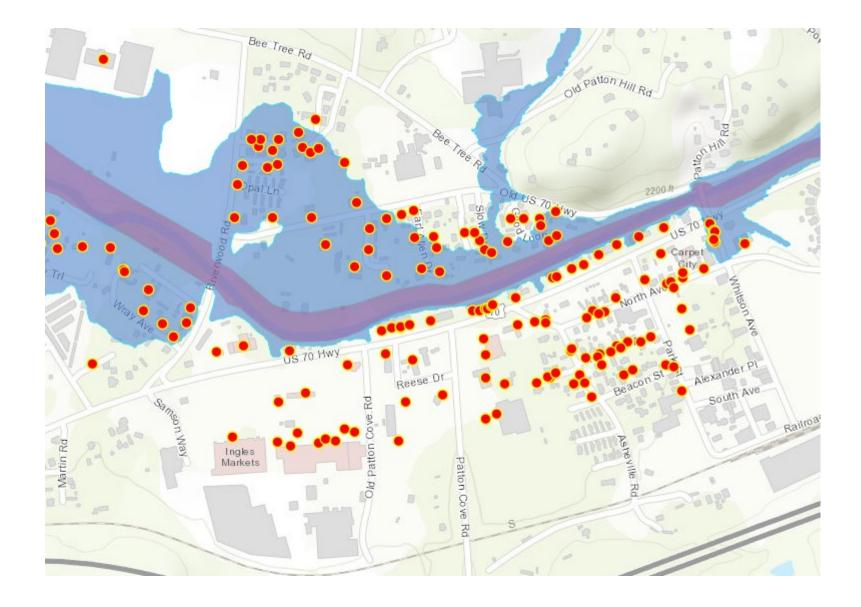


#### Flood Basics Continued

- BFE
- Freeboard
- Pre-Firm Structure
- Substantial Damage
- Substantial Improvement
- Commercial
- Residential







#### Flood Basics Continued

- Damage Assessments
- Colored Placards
- County Contractor

   Tetra Tech
- Substantial Damage



BUNCOMBE COUNTY

# Should I get Flood Insurance?

✓ In a mapped Special Flood Hazard Area (SFHA)

✓ Adjacent to a water course (i.e. stream, tributary, river)

 Outside of mapped SFHA's but near significant impervious area, roads, bridges, developed areas.







### **Mitigation Measures**

✓ Hazard Mitigation Grant Program

Property buyouts

Elevating Structures, Demolish and New Builds

✓ Application Process





### **Other Damages**







#### Other Damages Continued







✓ Colluvial and Other Unstable Soils, Debris Flow Pathways

✓ Next Steps After Reporting Damages





## **BC Planning and Development** 46 Valley Street

Start with Planning – planners and floodplain managers are here to help.
 Remember, no two properties or situations are created equally

✓ Lobby is open 8 AM – 5 PM (Monday through Friday)

✓ (828) 250-4830

<u>helenefloodpermits@buncombecounty.org</u> (flood specific) or <u>planninginfo@buncombecounty.org</u> (all other inquiries)



BUNCOMBE COUNTY